



Wildfire Activity: A Look Back and Outlook for Fall / Winter

The Drought Management Advisory Council Annual Meeting September 14th, 2021

> Cabe Speary Fire Environment Forester NC Forest Service



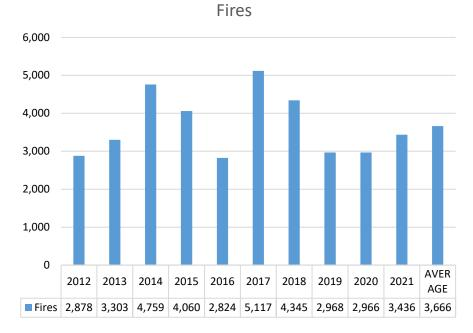
NC Forest Service Wildfire Activity

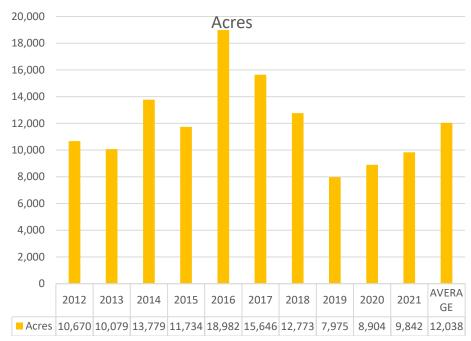
Period	# Fires*	# Acres*
9/1/20-8/31/21	3,436	9,842
Previous Year	2,966	8,904
10 Year AVG	3,666	12,038
Deviation from AVG %	-6	-18

* These numbers do not include fires on federal lands.



NC Forest Service Wildfire Activity, 2012-2021





* These numbers do not include fires on federal lands.



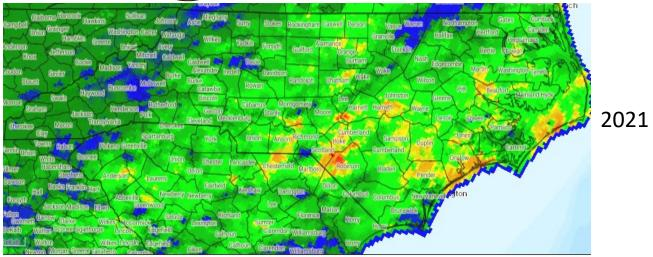
Keetch-Byram Drought Index (KBDI)

KBDI is a soil/duff drought index that ranges from 0 (no drought) to 800 (extreme drought) and is based on soil capacity of 8 inches of water. Factors include latitude, maximum daily temperature, daily precipitation, antecedent precipitation, and annual average precipitation.

- Between **0** and **200**, soil moisture and large class fuel moistures are high and do not contribute significantly to fire intensity.
- Readings of **201-400** are typical of late spring, early growing season. Lower litter and duff layers are drying and beginning to contribute to fire intensity.
- Readings of **401-600** indicate a possible burgeoning drought and are seen in late summer/early fall in drier years. Lower litter and duff layers burn intensely.
- Readings of **601-800** are associated with severe drought. Intense, deep burning fires with significant downwind spotting. Extensive mop-up required. Live fuels burn actively.



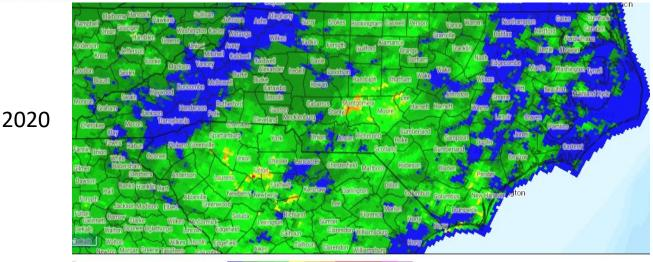
KBDI Map



Keetch-Byram Drought Index

100 200 300 400 450 500 550 600 650 700 750

From today (Sep 13) at 8 am



Keetch-Byram Drought Index

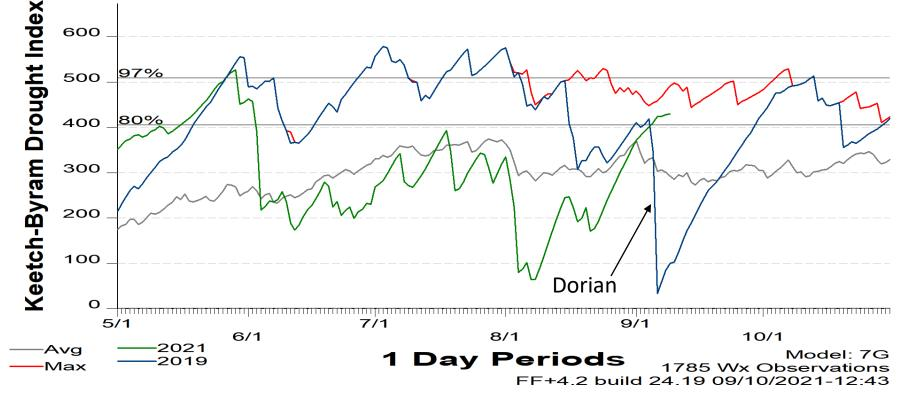
From Sunday, Sep 13, 2020 at 8 am

100 200 300 400 450 500 550 600 650 700 750



Coastal KBDI, Summer 2021

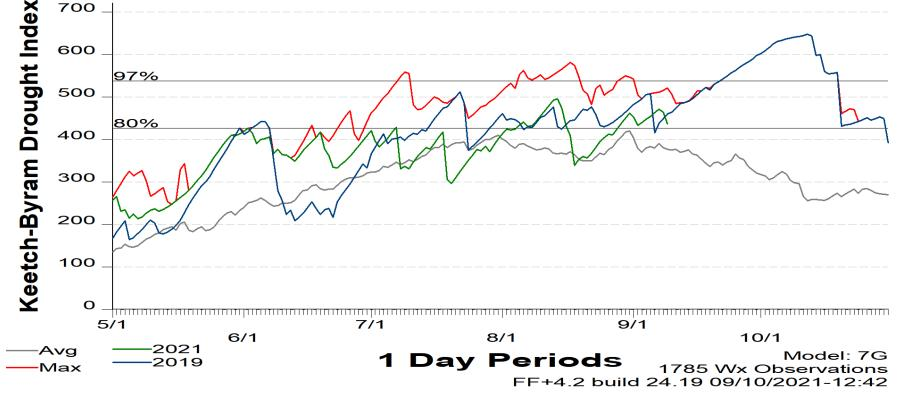
SIG - Coastal 2012 - 2021





Piedmont KBDI, Summer 2021

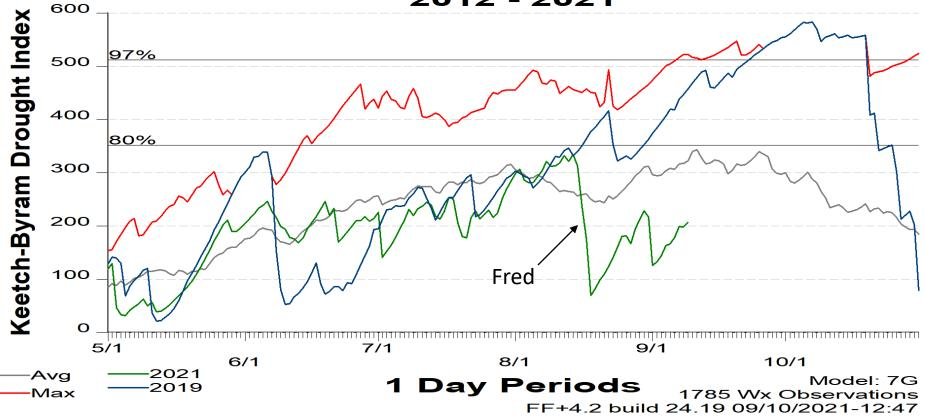
SIG - Piedmont 2012 - 2021





Mountains KBDI, Summer 2021

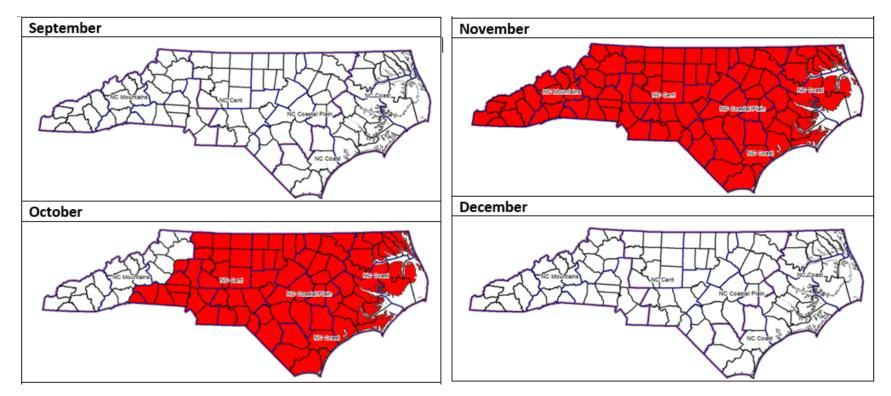
SIG - Mountains 2012 - 2021

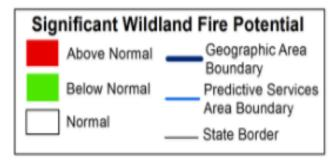




SIGNIFICANT WILDLAND FIRE POTENTIAL OUTLOOK









Meyer M. "Cabe" Speary, R.F 899 Fire Environment Forester <u>cabe.speary@ncagr.gov</u> 252-325-3089

http://www.ncforestservice.gov/